

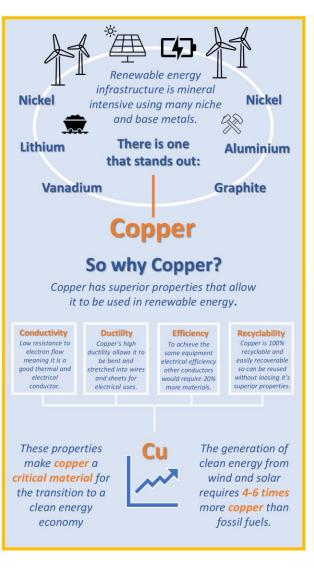
# TERTIARY MINERALS PLC

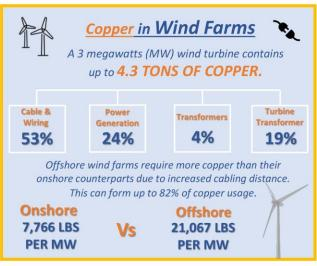
# PROJECT FOCUS MUKAI COPPER PROJECT

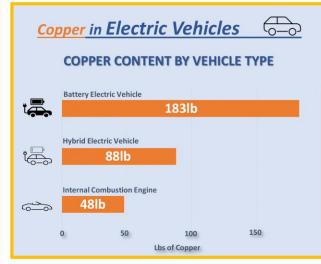
"Exploring for Tier 1 deposits in elephant county....."

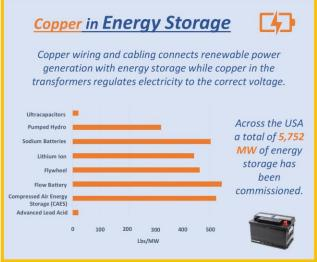
#### Copper - The clean energy transition metal

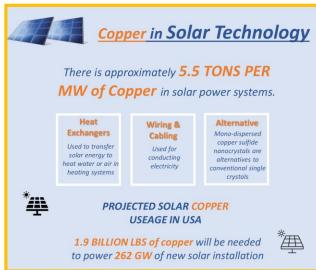












# **Mukai Project - Summary**



- Copper is the No.1 metal needed for the clean energy transition.
- Mukai Prospect is located:
  - adjacent to First Quantum Minerals' (FQM) Trident Project, which includes the giant Sentinel Copper Deposit and integrated copper concentrator and refinery and the newly opened Enterprise Nickel Mine.
  - close to Arc Minerals' \$88.5 million Zambia Copper Project JV with Anglo American.
- Included in Tertiary's Data Sharing & Technical Cooperation Agreement with FQM. Extensive project data now provided by FQM.
- Trident mines host rock sequence and copper and nickel soil anomalies successfully targeted by FQM on Mukai licence boundary at FQM's Tirosa Prospect. Drilling intersected copper mineralisation on project boundary.
- 1960s soil sampling shows copper soil anomaly on FQM's Tirosa Copper-Nickel Prospect continues into Mukai Project area as a prime target.
- Follow up soil sampling planned as soon as environmental permits approved.

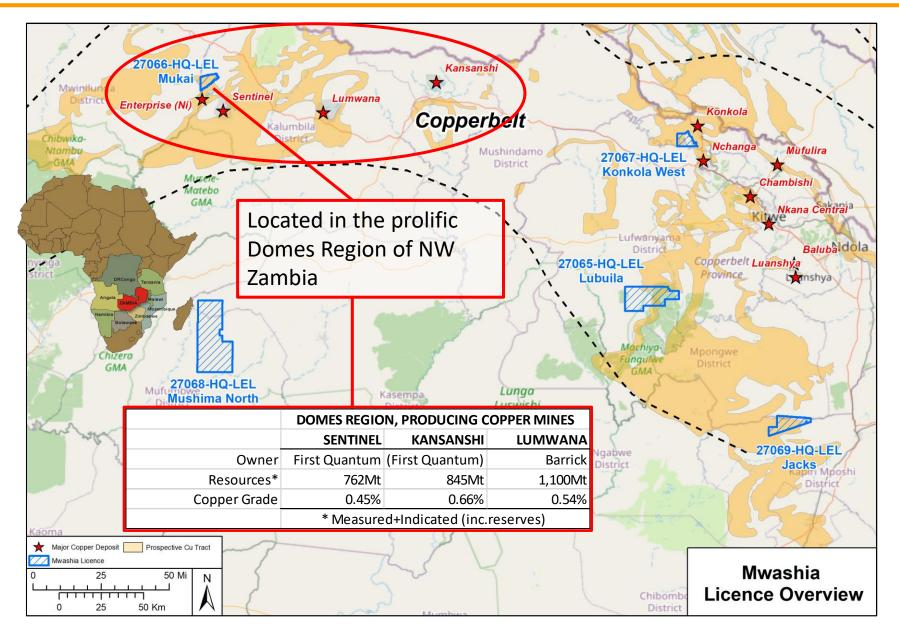


First Quantum Minerals Sentinel Copper Mine & Processing Plant



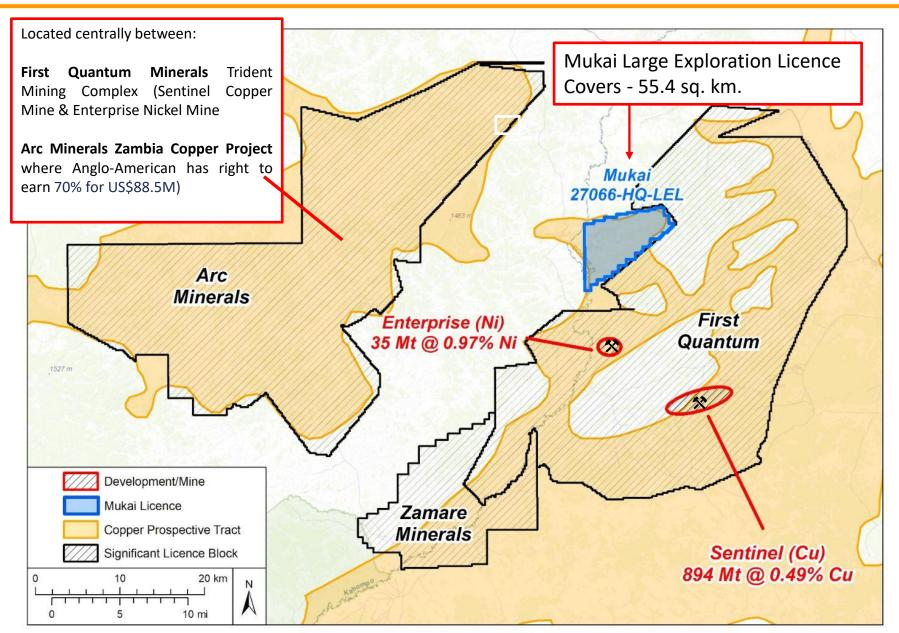
# **Mukai Project – Elephant Country**





#### **Mukai Project - The Right Address**





#### **Mukai Project - Agreement with FQM**





In September 2022 Tertiary and global copper producer First Quantum Minerals signed a *Data Sharing & Technical Cooperation Agreement* for Mukai and Mushima North Projects whereby:

- ➤ FQM has provided Tertiary with all of its historical exploration data for the two licence areas and Tertiary will submit its exploration results to the Technical Committee on an ongoing basis.
- FQM & Tertiary have established a Technical Committee with the objective to work collaboratively with respect to advancing exploration and development of the Projects.
- ➤ The Technical Committee will advise and assist Tertiary in relation to all technical matters relating to the Projects.

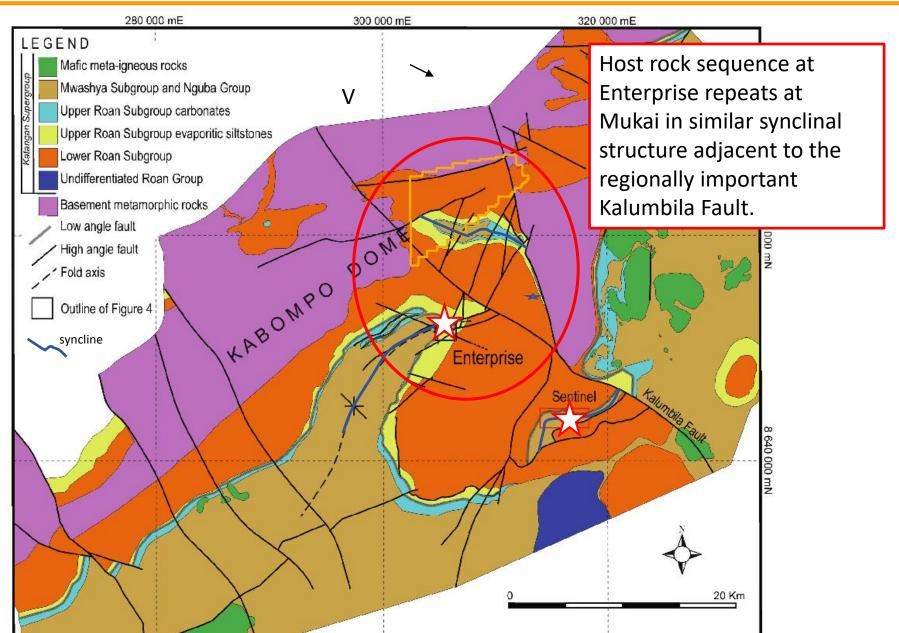
Data provided by FQM for the Mukai Project includes:

- Geological mapping & interpretation
- Airborne magnetics, electromagnetics and radiometrics
- Soil sample results from immediate adjacent areas
- Drilling results from immediately adjacent Tirosa Project



#### **Mukai Project - Prospective Geology**

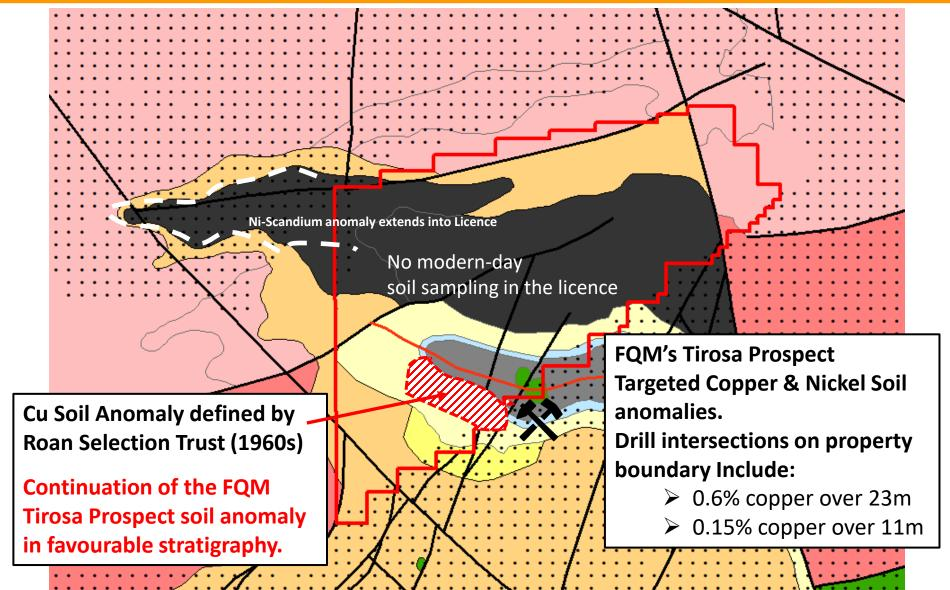




# **Mukai Project - Priority Targets**








# **Mukai Project - Next Steps**



- Follow up soil sampling planned as soon as Environmental Project Brief approved and Forrest Permit obtained.
- ➤ 475 samples to be collected on 300m x 300m grid with field pXRF analysis returning real time copper and nickel values, allowing immediate follow up on tighter sampling grid.
- Anticipate follow-up drilling in 2023.



#### **TYM: Latest Company Presentation**



